

## **Thank You!**









Office of Supervisor Mandelman, District 8



This report was support for the San Francisco County Transportation Authority through a grant of Proposition K Local Transportation Sales Tax funds.



# **Recap Meetings**

#### Slow Triangle Summer Workshop Series Flow



Workshop #1 - 06.23.22

Gathered thoughts on Design Values

Workshop #2 - 07.07.22

Shared collaborative brainstorming

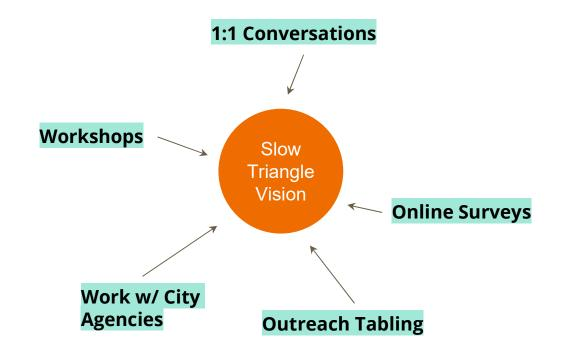
Workshop #3 - 07.28.22

Draft Presentation + Feedback

Workshop #4 - 08.09.22

Final Presentation + Feedback

# Methodology





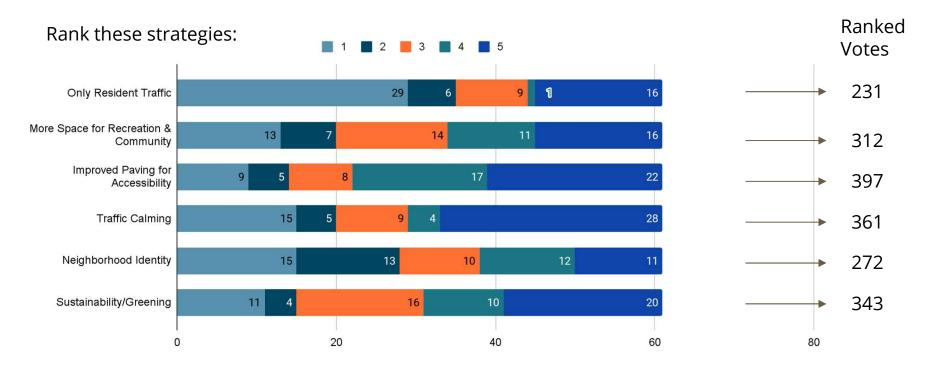
## **Limitations**

#### **Data Gathering - Combination of 3 Projects/Studies**

Data is not perfect - Qualitative or Quantitative

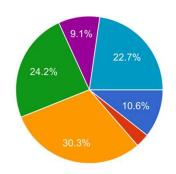
- Data Collection Sample Size → Margin of Error
- Biases affect data gathering and analysis and presentation
- Limited time and resources not feasible to poll and interview every resident and visitor

That's why we rely on your perspectives and voice throughout the process and why this is an ongoing developing vision.



Survey results as of 08.09.22 - 62 Respondents

Which one above design consideration would you prioritize in the next 5 years? 66 responses



- Only resident through traffic within the neighborhood boundaries
- Increased spaces (ex. bulbouts) for community and leisure activities
- Improved paving & raised crossings (ex. crosswalks, curbcuts) to ease mobility...
- Traffic Calming Measures such as Improved Bike Infrastructure
- Installation of Neighborhood Identity S...
- Adding Sustainability Measures includ...

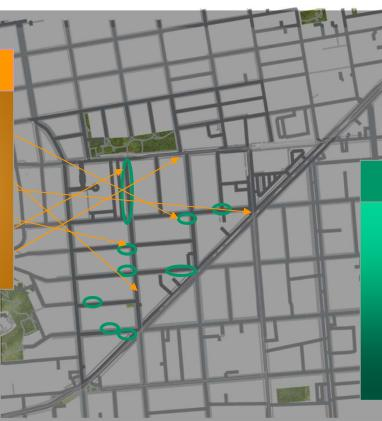
# 62 Respondents said that our vision should prioritize (in order)

- Improved Paving for Accessibility
- Traffic Calming
- Sustainability & Greening
- Neighborhood Identity

Survey results as of 08.09.22 - 62 Respondents

#### **Traffic Calming**

- Mid-block crossing
- Raised crossings
- Protected Bike Lane
- Slower Speed Limit
- 45 and 90 Degree
   Parking & Stall Lines
- More Street Lights
- Flashing Ped Lights



#### **Greening**

- Increase street trees
- Rewards for Guerilla Gardening
- Learning & Pollinator
   Gardens
- Balance between Lightning & Canopy
- Community Care

#### **Accessibility**

- Safer crossings signal,lighting, curb cuts, blind
- Bulk trash collection clear sidewalks
- Raised Crossings
- Seating at Bulbouts
- Narrow sidewalk
- Restore Left on Market



#### **Neighborhood Identity**

- Noe Commons
- Low Income Housing@ Safeway Site
- Memorialize Telephone Poles
- Renovate Church St
- Activate Noe between Duboce &14th

# **TransBASE Dashboard - Reported Collisions**

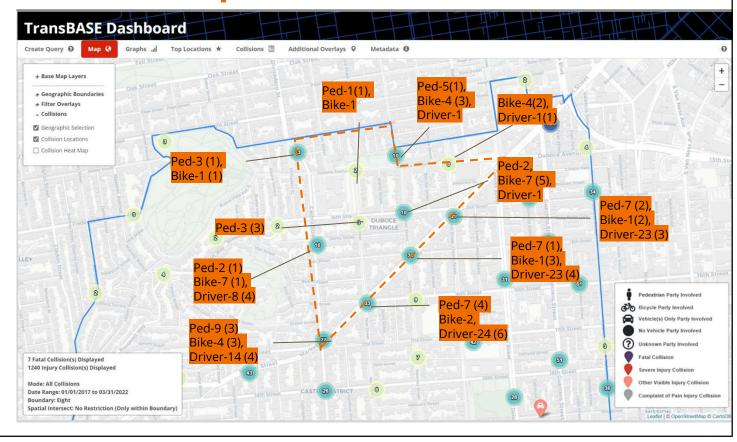
Totals (Since 01.01.17 - 03.31.22)

Pedestrian - 44 (21 - Other Visible Injury or more severe)

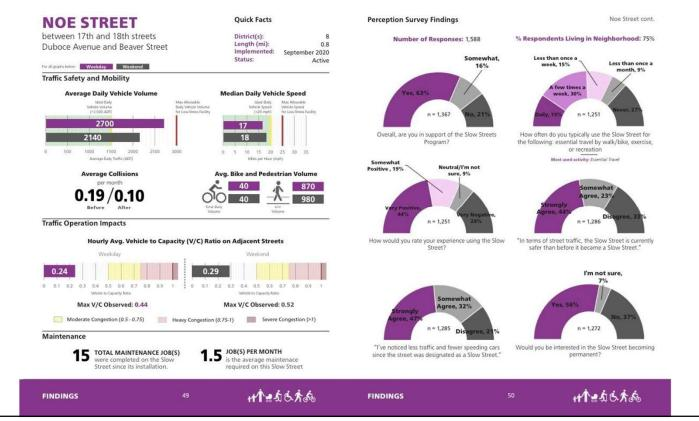
Bike - 32 (20 - Other Visible Injury or more severe)

Driver-95 (24 - Other Visible Injury or more severe)

Other Visible Injury or more severe indicates at least a cut/bruising caused by collision.



# SFMTA Slow Street Evaluation Report 2021



# **Example Existing Projects & Current Status of Slow Sts**

#### Better Market St.



#### Page St





#### Slow Street Vote 9/20

"In September, the board of the San Francisco Municipal Transportation Agency will vote on a permanent program that includes these streets, and could add or remove others."

- "S.F.'s Slow Streets face crucial vote about their future. Does Mayor London Breed support them?" by Mallory Moench, SF Chronicle - 8/7/22

#### **Fiscal Considerations**

#### SF Park Alliance Funding





#### 2023/2024 Budget Cycle

#### **How it works**

December	March	June	July	August
•	•	•	•	•
Departments get	Departments send	The Mayor proposes a City Budget	The Board amends and approves the budget	The Mayor signs the budget
propose budgets	and Board	oity budget	approves the badget	budget

#### **Budget Addback Process**

"Every year, after the mayor submits a budget proposal, the Board of Supervisors' budget committee makes cuts to the mayor's proposal and gathers community input to add or restore programs seen as important."

- How the Sausage Gets Made in SF's Budget: Nonprofits Jockey for 'Add-Backs' by Mike Ege, San Francisco Standard

#### Addbacks to SF's 2022-23 and 2023-24 Budget (General Fund Only)

Basic Operations	FY24 Total Tot Spending Number Spendin	FY24 Number	FY23 Number	
Climate Protection         1         \$3M         0           I feature Leatent & S         9         \$2M         3           I feature Leatent & S         9         \$2M         5           I feature Leatent & S         5         \$2M         5           I feature Leatent & S         4         \$1M         4           I collection & 7         \$1M         4         \$1M         4           I collection & 7         \$1M         4         \$2M         7           Contract and People         12         \$2M         7         ************************************	\$875K 10 \$2	4	6	Arts & Culture
National N	\$400K 2 \$800	1	1	Basic Operations
Verbinners         9         SUM         3           Hondersnees         5         S2M         5           Housing         2         S2M         1           Immigrants         4         S1M         4           LGBTGAA         7         S1M         4           Neighborhood, Ginulla Business & Enfrests         27         S9M         16           Soriors and Policysis         12         S2M         7           Worldschilders         6         S4M         3           Worldscore Support         7         S1M         6           Youth and Education         9         S4M         5	\$0 1 \$3	0	1	Climate Protection
Noveling   2   \$2M   1	\$725K 12 \$2	3	9	
Immigrants	\$2M 10 \$3	5	5	Homelessness
LOBTCUA+         7         STM         4           Holiphonous, Small         27         SSM         16           Seniors and Feeder         27         SSM         16           Seniors and Feeder         12         SZM         7           Victoria and Feeder         6         S4M         3           Wondrore Support         7         STM         6           Youth and Education         9         S4M         5	\$300K 3 \$2	1	2	Housing
Neighborhood, Small Duriness & Zor         S9M         16           Bouriness & Zorvest         12         \$2M         7           Robins and People (Classification)         12         \$2M         7           Wichard States         6         \$4M         3           Workforce Support         7         \$1M         6           Youth and Education         9         \$4M         5	\$1M 8 \$2	4	4	Immigrants
Outgrapes         Z/         SVM         16           Softers and Policyles         12         SZM         7           Wildestalline         6         S4M         7           Woodroor Support         7         S1M         6           Youth and Education         9         S4M         5	\$300K 11 \$1	4	7	LGBTQIA+
12   SZM   7	\$7M 43 \$15	16	27	
Workforce Support         7         \$1M         6           Youth and Education         9         \$4M         5	\$1M 19 \$3	7	12	
Youth and Education 9 \$4M 5	\$2M 9 \$6	3	6	Women
	\$875K 13 \$2	6	7	Workforce Support
Subtotal 94 \$31M 59	\$610K 14 \$4	5	9	Youth and Education
	\$16M 155 \$47	59	94	Subtotal
District Addbacks 132 \$9M 38	\$2M 264 \$11	38	132	District Addibacks
Total 226 \$40M 97	\$18M 419 \$58	97	226	Total



## **TRAFFIC CALMING**

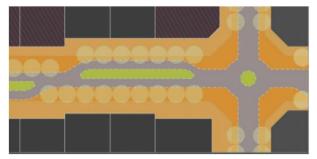


Extended pedestrian realm using street painting / paving & movable furniture

# Rumbles, Speed Tables, and Raised Crosswalks



**Medians & Traffic Circles** 



# **Zig Zag striping and Chicanes**



# **SUSTAINABILITY/GREENING**







## **NEIGHBORHOOD IDENTITY**





Paving
Patterns &
Activated
Pedestrian
Realm



furniture at bulbouts

**LED** lighting on



# Community programming & Wayfinding

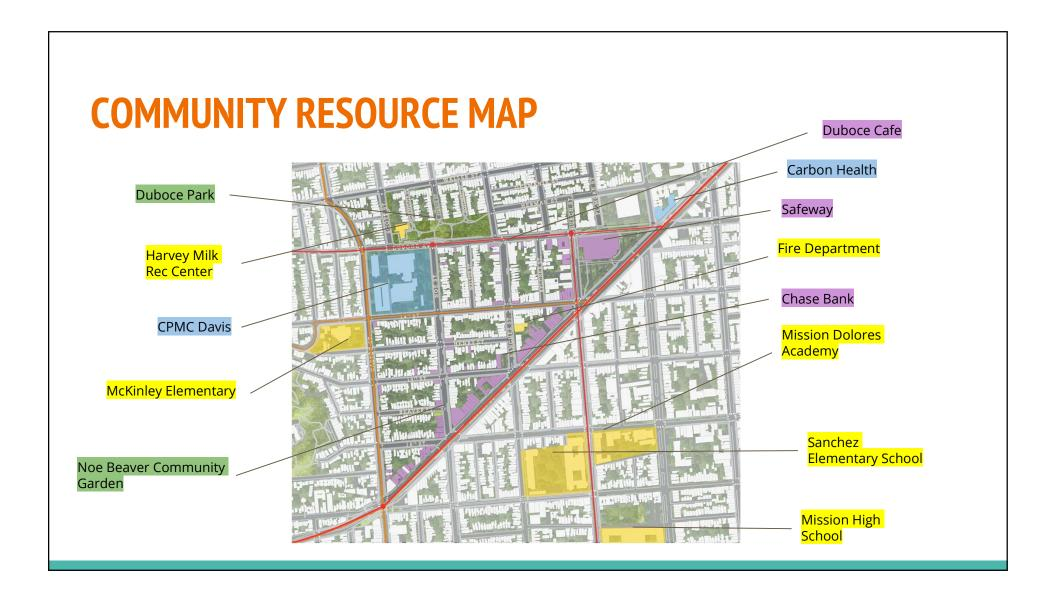






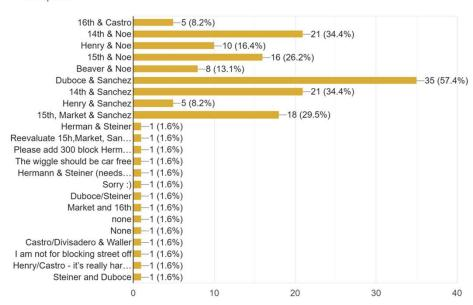
## **ACCESSIBILITY**





#### **SURVEY RESULTS**

Which of the following intersections should Slow Triangle prioritize?
61 responses



- 1. Duboce & Sanchez
- 2. 14th & Noe, 14th & Sanchez
- 3. 15th, Market & Sanchez
- 4. 15th & Noe

# **TOOLKITS - NACTO & BETTER STREETS SF**





# **KEY INTERSECTIONS**



## **Duboce & Sanchez**

#### **Sanchez Bikeway**

Design for slow speeds and increase safety for all users



Phase 1 - Add street painting on Sanchez & Steiner and paint path across intersection. Improve visibility of stop sign on Steiner.



Phase 2 - Add raised crosswalk or speed table on Steiner. Switch to parallel parking to accommodate a bike median along Sanchez.



## **DUBOCE & SANCHEZ - Trade Offs**

#### **Positives**

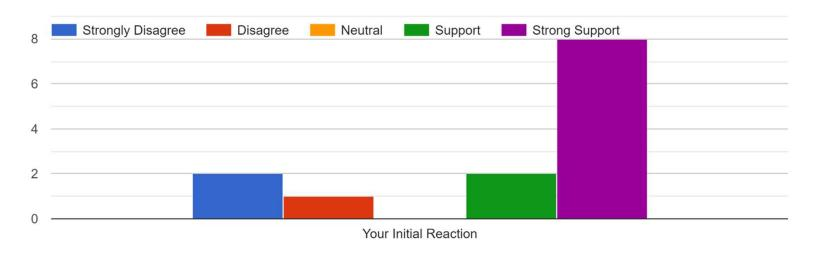
- Anticipated safety improvements for all users from Increased signage visibility
- Midblock crosswalks reduce pressure at intersection
- Design for 15 mph speed to increase safety
- Community & Identity building
- Proposed Bike Street would limit traffic on Sanchez

#### Negatives

- Mid-block crosswalks may cause conflict with MUNI and require cars to stop more often
- Phase 2 bike median would reduce parking on Sanchez
- Slower vehicle speeds may increase commute time and impact traffic flow
- Higher maintenance costs

# **DUBOCE & SANCHEZ - Survey**

**Duboce & Sanchez** 



Survey results as of 08.09.22 - 13 Respondents

# MARKET, 16th & NOE



Increasing pedestrian/ non-vehicular traffic, while still allowing local vehicle and delivery truck access



**Phase 1** - Add Lighting, planters, signage & paint street



Phase 2 - Repave street with brick

# MARKET, 16th & NOE - Trade Offs

#### **Positives**

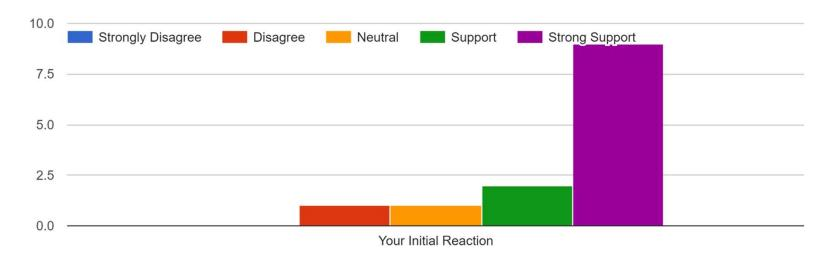
- Increased pedestrian/bike traffic to businesses
- Anticipated safety by reducing vehicular traffic
- Slows speeds
- Builds Community & Neighborhood Identity
- Increased greening and lighting

#### Negatives

- Reduced vehicle access may impact traffic elsewhere
- Potentially less vehicular traffic to businesses
- May increase commute time for locals who typically drive down Noe
- Higher maintenance costs

# MARKET, 16th & NOE - Survey

Market, 16th and Noe



Survey results as of 08.09.22 - 13 Respondents

# Market, 15th & Sanchez



Bike painting along 16th continues down to Sanchez & Market Intersection, integrating with expanded bulb-outs currently under construction. Wayfinding supports identity and clarifies access

# Market, 15th & Sanchez - Trade Offs

#### **Positives**

- Anticipated safety improvements for all users from Increased signage visibility
- Design for 15 mph speed to increase safety
- Community & Identity building
- Proposed Bike Street would limit traffic on Sanchez

#### Negatives

- Slower vehicle speeds may increase commute time and impact traffic flow
- Higher maintenance costs

# **Steiner st**



The proposed painted bike street will continue past Sanchez along Steiner until Waller. Stop sign to be added at Herman and Steiner and raised crosswalk to be exaggerated

## Webster & Waller



Bike painting along 16th continues down to Market Intersection, integrating with expanded bulbouts currently under construction. Wayfinding supports identity.

# **Webster & Waller - Trade Offs**

#### **Positives**

- Anticipated safety improvements for all users
- Design for 15 mph speed to increase safety
- Community & Identity building
- Proposed Slow Street would limit traffic

#### Negatives

- Interventions may reduce parking on
- Slower vehicle speeds may increase commute time and impact traffic flow
- Higher maintenance costs

# **Noe between Duboce and 14th**



Phase 1 - Sidewalk Activities & Programming & Community Sidewalk Painting



Phase 2 - Street Furniture, Ped Lighting, Greening



#### Noe between Duboce and 14th - Trade offs

#### **Positives**

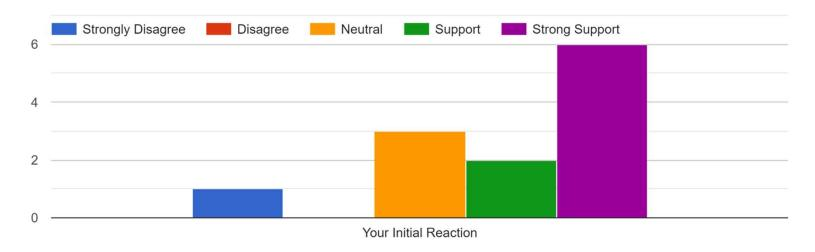
- Opens up previously underutilized space
- Opportunity to partner with hospital for health related programming
- Improves Lighting
- Build social cohesion

#### Negatives

- Potential unwanted noise from increased programming on site
- Cost and Maintenance needs to be defined and evaluated

# Noe between Duboce and 14th - Survey

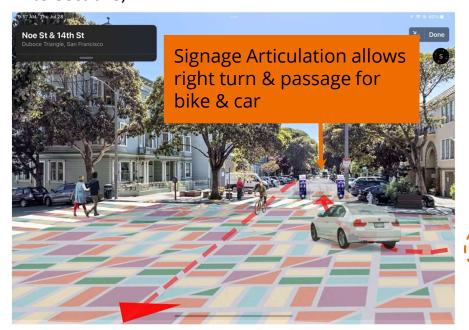
Noe Between Duboce and 14th



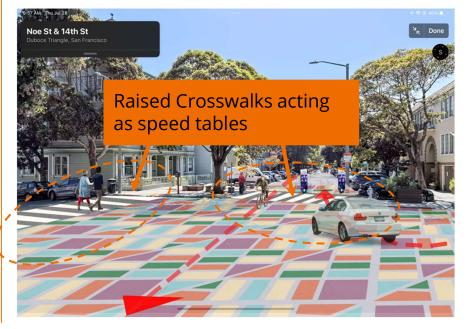
Survey results as of 08.09.22 - 13 Respondents

### 14th & NOE (Shown), 15th & NOE, 14th & SANCHEZ

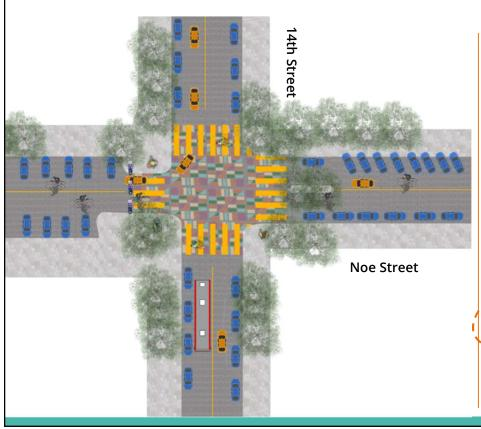
Phase 1 - Update Signage + Painted Intersection (Would apply similar treatment to other intersections)



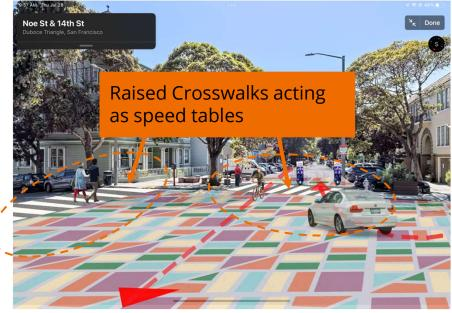
Phase 2 - Raised Intersection & Integrate Bulbouts



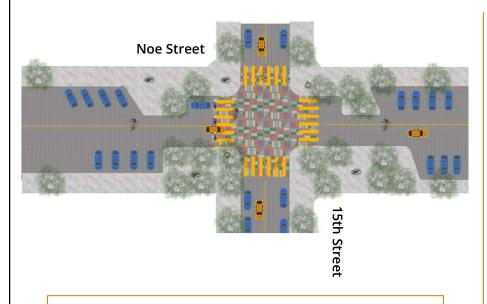
## 14th & NOE (Shown), 15th & NOE, 14th & SANCHEZ



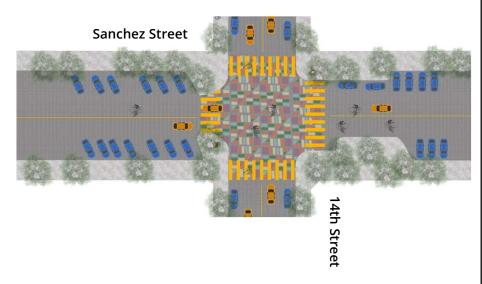
Phase 2 - Raised Intersection & Integrate Bulbouts



## 15th & NOE (Shown), 14th & SANCHEZ (Shown)



15th and Noe with the same Intervention



14th and Sanchez with the same Intervention

# 14<sup>th</sup> & NOE (Shown), 15th & NOE, 14th & SANCHEZ - Trade Offs

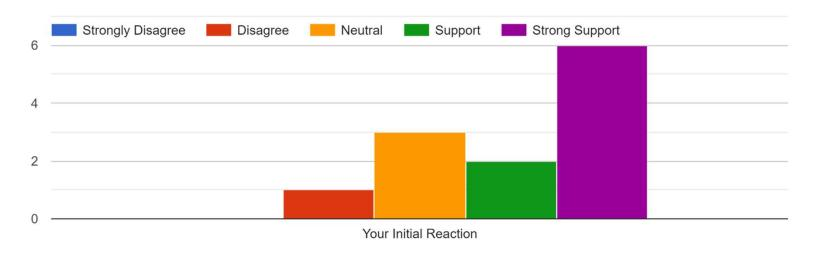
#### **Positives**

- Anticipated safety by reducing vehicle speeds
- Slows speeds by raising awareness
- Supports neighborhood identity

- Muni will be slowed with additional crossings on 14th (logistical concerns)
- Parking Spots will have to be removed to accommodate new infrastructure (minimal)
- Increases maintenance costs

## 14th & NOE, 15th & NOE, 14th & SANCHEZ - Survey

14th and Noe



Survey results as of 08.09.22 - 13 Respondents

### 14th Street Traffic Calming On Walter and/or Belcher



Phase 1 - Raised Crossing w/ Painted Intersections with Daylighting & Yield Signage



Phase 2 - Raised Intersections as Rumbles




## 14th Street Traffic Calming On Walter and/or Belcher





Phase 2 - Raised Intersections as Rumbles



## 14th Street Traffic Calming - Trade offs

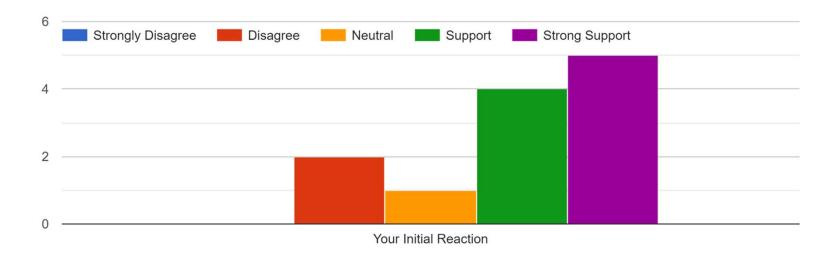
### **Positives**

- Cars on 14th will slow down at rumbles/raised crossings reducing potential collisions
- Will accommodate crosses at T-Intersections on 14th

- Muni will be slowed with additional crossings (logistical concerns)
- Parking Spots will have to be removed to accommodate new infrastructure

## 14<sup>th</sup> Street Traffic Calming - Survey Result

14th Street Traffic Calming (including Waller, Castro, Noe, Sanchez, etc)



Survey results as of 08.09.22 - 13 Respondents

### **Noe & Beaver**

Phase 1 - Extend existing median with flex hit posts and planter. Add striping for a cross walk from Beaver to Noe



Phase 2 - Replace flex hit posts and striping with a permanent extended median.



### **Noe & Beaver**

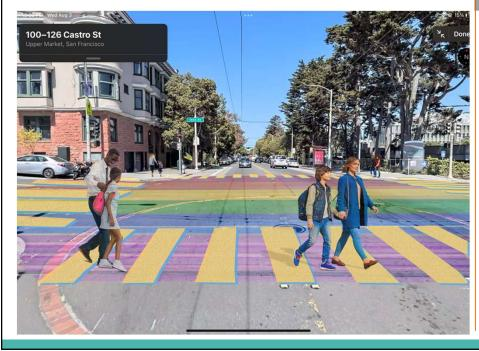
### **Positives**

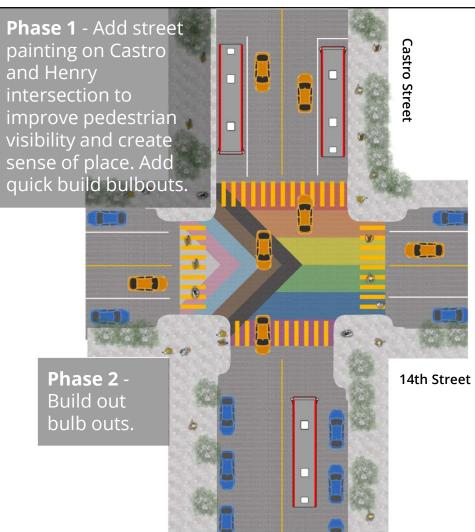
- Adds an additional crossing for pedestrians to cross from Beaver to other side of Noe
- Provides additional greening in existing median

- Implementation Costs
- Requires additional study to access crossing safety

### 14th & Castro

Improve pedestrian safety and visibility crossing to and from McKinley Elementary.





### 14th & Castro

### **Positives**

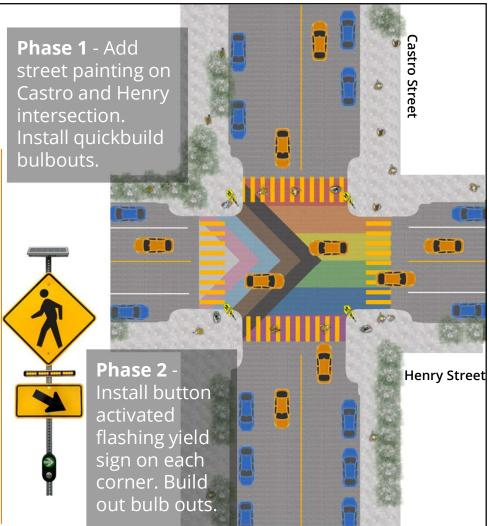
- Raises visibility of pedestrian crossings especially for youth pedestrians
- Supports sense of place with addition of crosswalk painting

- Parking Spots will have to be removed to accommodate new infrastructure - give bulbout installation and daylighting for pedestrian visibility
- Implementation cost, permanence, and potential impact to utilities + drainage



Improve pedestrian safety and visibility crossing to and from McKinley Elementary.





## 14th Street Traffic Calming - Trade offs

#### **Positives**

- Raises visibility of pedestrian crossings especially for youth pedestrians
- Flashing yield sign will reassure crossings especially at night.
- Supports sense of place with addition of crosswalk painting

- Parking Spots will have to be removed to accommodate new infrastructure - given bulbout installation and daylighting for pedestrian visibility
- Implementation cost, permanence, and potential impact to utilities + drainage

### **Church Street Greening & Placemaking**

Phase 1 - Plant Street Trees on Both Sides of Church. Beautify building facade with a community mural.



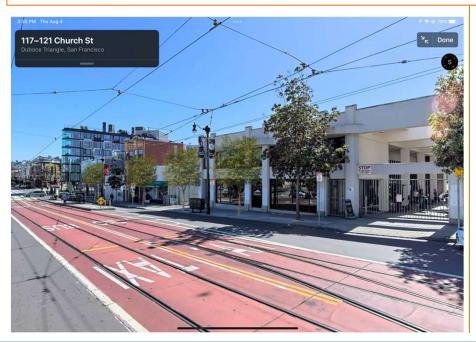
Phase 1- Update striping on Church & Duboce to improve visibility.








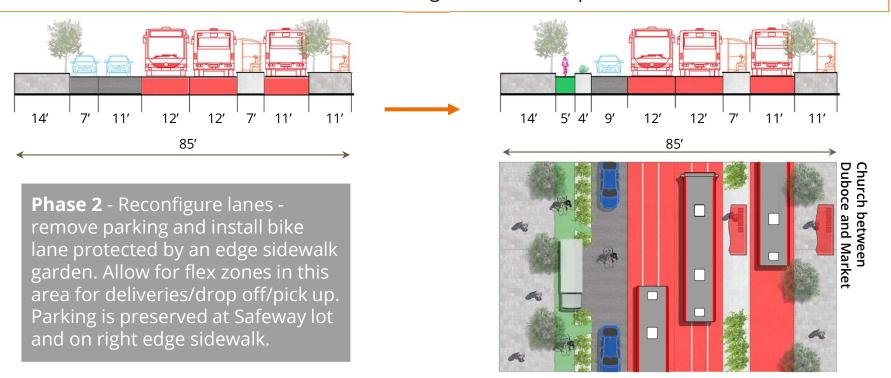
Phase 1 - Plant Street Trees on Both Sides of Church.





### **Church Street Greening & Placemaking (cont)**

Phase 2 - Narrow Street Corridor and Create Park Edge Conditions as protected bike lane



## 14th Street Traffic Calming - Trade offs

#### **Positives**

- Protected bikeway improves cyclist safety
- Flex Zones allow for pick up/drop off/ deliveries for businesses as well as existing parklets
- Street Trees and Planters enhance greening
- Supports sense of place with addition of mural

- Parking Spots removal
- Requires parking study + must negotiate parking allowance with Safeway
- Implementation cost of street trees and lane reconfiguration, permanence, and potential impact to utilities + drainage

## **Wayfinding & Programming: Signage**













## **Programming: Noe Fitness Trail & Duboce Pollinator Path**



**Bulb outs** with wayfinding and mini fitness parks















Programming, e.g. free outdoor yoga or zumba classes

Finish with meditation

at Scott Street

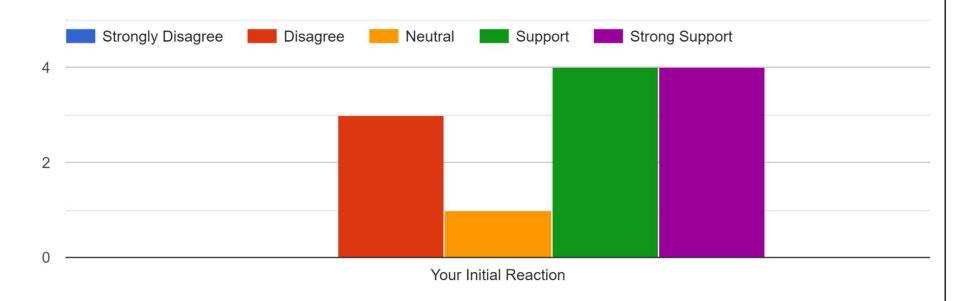
Labyrinth



Educational signage next to vegetation throughout neighborhood

## **Programming: Noe Fitness Path - Survey**

**Bulbouts & Fitness Path** 



Survey results as of 08.09.22 - 13 Respondents

## **Thank You!**

Questions/Feedback?